

SmarterTrack 2014

PC Navigation & Electronic Charting System
AIS Performance Features

Order now or upgrade for free

www.digitalyacht.co.uk

TEL + 44 1179 554474



SmarterTrack 2014 is now shipping and has a host of new features which position it as the most powerful PC electronic charting solution for AIS integration

Standard Features

- Utilises Navionic's charts compatible with GOLD & PLATINUM charts with unique feature to copy chart data to PC hard drive. Ideal for use in mixed plotter PC systems and save on e charting costs
- Full chart layering with selectable chart features
- Now also compatible with Navionic's SONAR charts for extended depth contour details
- Full real time navigation with tracking, log book, route planning and data exchange to compatible plotters
- Weather overlay capability with animated GRIB files
- Sophisticated AIS target displays, alarms and overlays
- MOB facility
- Configurable alarms for CPA/TCPA, anchor drift, GPS failure
- Easy operation Optimised tool bars for touch screen – ideal for use with Windows 8
- NMEA 2000 version available with USB-NMEA 2000 interface



Traditional chart plotters can't match SmarterTrack's impressive AIS target overlay and sophisticated CPA/TCPA tracking capability.



- Click on a target and bring up dynamic and static AIS target data
- Targets can have an optional target summary tag which is displayed continuously



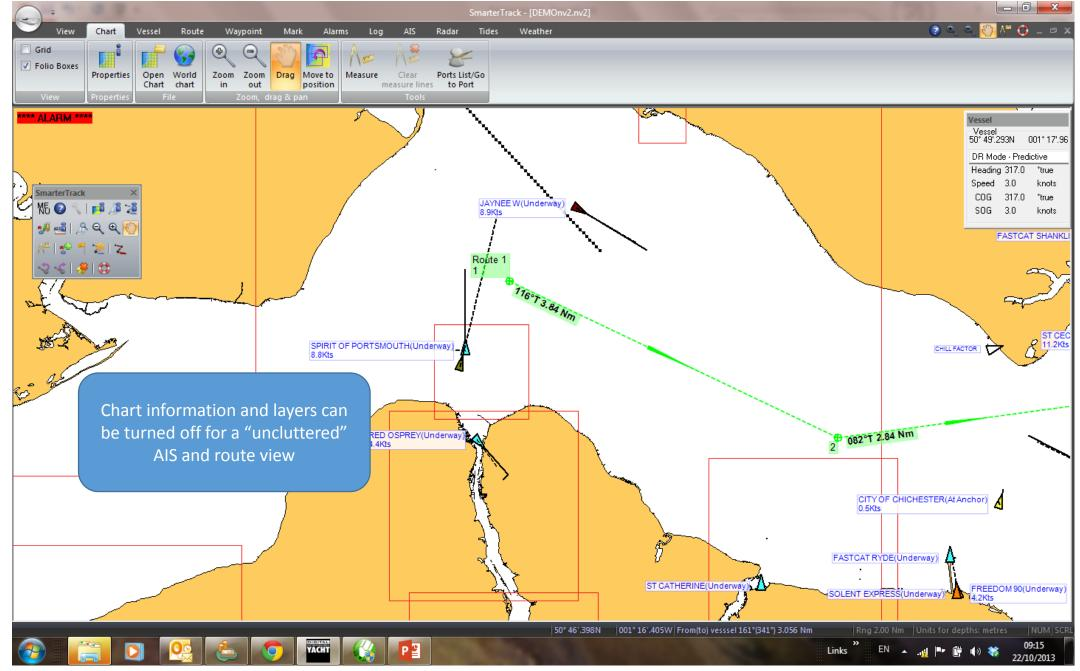


 AIS targets are colour coded for easy identification. Note also the heading line and course predictor from targets to help anticipate dangerous targets and collisions



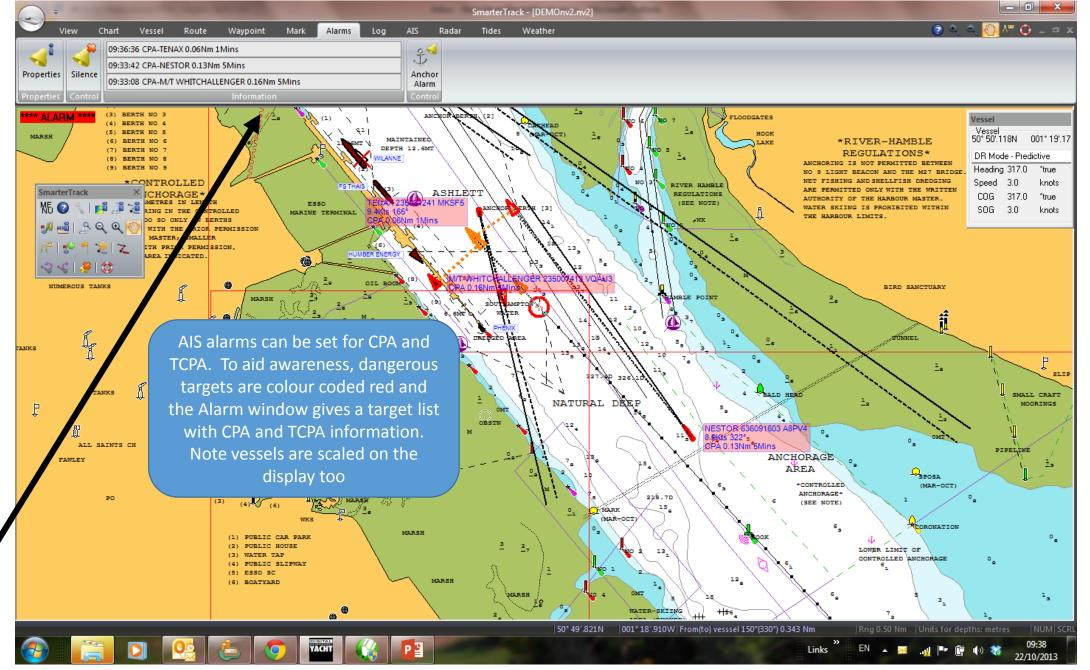


- The charting screen can be "decluttered" leaving just your active route and AIS targets as required.
- SmarterTrack supports multiple charting layers so the data can be presented in a custom format



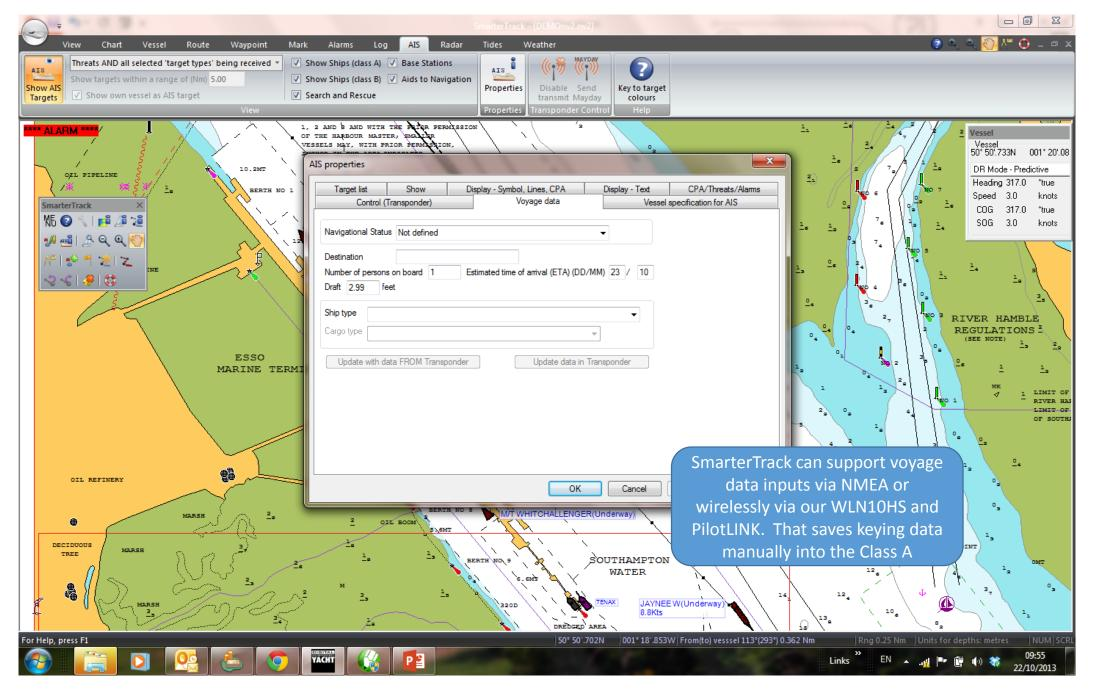


- Alarms can be set for closest point of approach and time to closest point of approach.
- Targets that are dangerous and activating an alarm are coloured red on screen and a heading line visually indicates the danger point
- Note (by the toolbar) a drop down list of alarms (with time stamp) is available



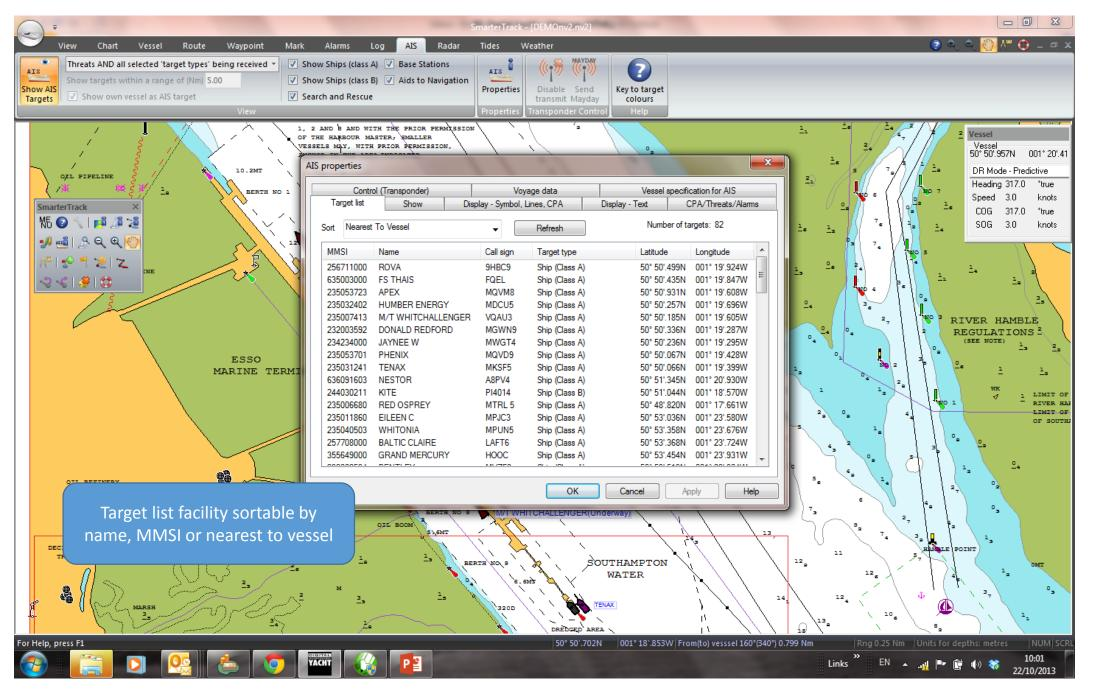


When integrated with a Class A AIS, voyage data can be sent to the AIS direct from SmarterTrack. It supports a wifi link too via our WLN10HS



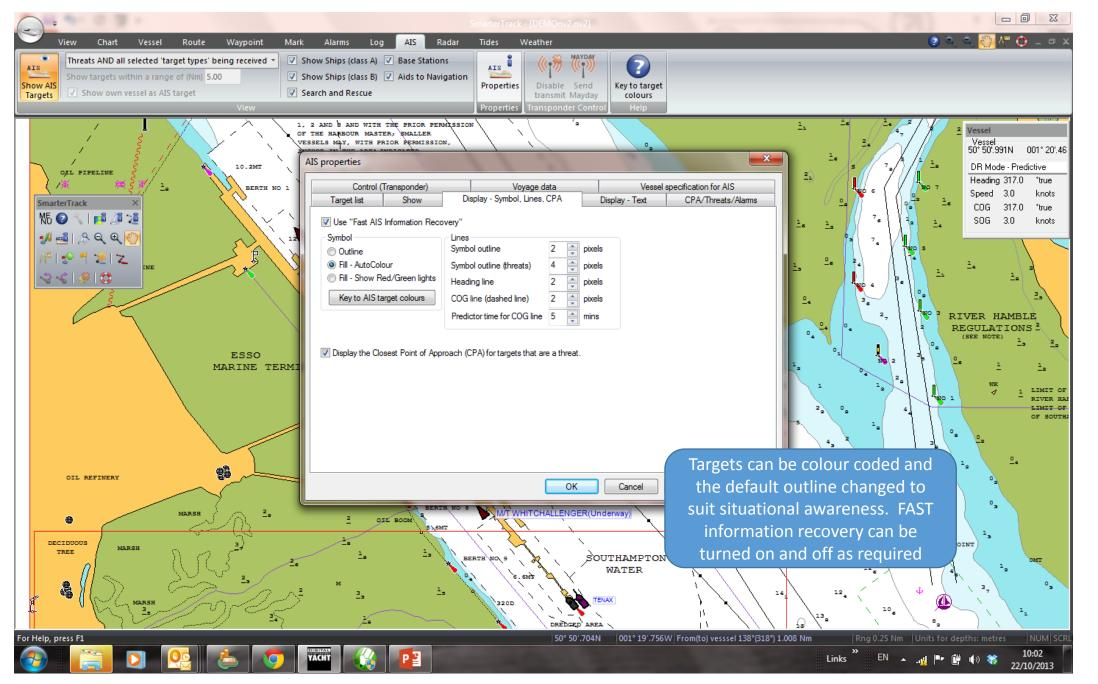


- Select target list for a sortable table of targets.
- Choose to sort by MMSI, name or nearest vessel





- FAST a new AIS info recovery system allows static data to be gathered from SmarterTrack's internal memory rather than waiting for the static data transmissions
- Target graphics can also be preset





 AIS target labels with dynamic and static information can be configured

