



Follow our daily newsfeed at www.digitalyacht.net

SOLUTIONS

System Packs From Digital Yacht

Our growing product line now allows us to create "bundle" solutions for the latest in electronic navigation. In this issue we look at AIS Solutions where we can offer Class B transponders for multiple applications from jetski and tender tracking right through to iPad and tablet based navigation with our AIT3000

PC Solutions provide a powerful yet value based big screen navigation solution integrating our AIS and sensor products with Aqua Compact Pro and our Navionics based SmarterTrack software

iSeaSense is the systems approach for our range of instrumentation sensors which now includes GPS, depth, speed, wind and compass. These can now be integarted into NMEA 0183 and NMEA 2000 systems and provide a complete on board solution with tablet and PC connectivity too.

Welcome to Digital Yacht Solutions!

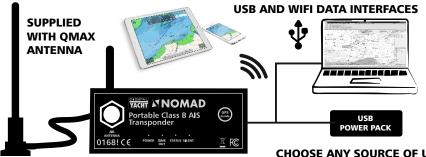


DIGITAL UPDATE SEPTEMBER 2017

In this issue:

Class B AIS Solutions - AIS for every application PC Navigation Solutions - Innovative PC based navigation iSeaSense Solutions - Use your iPad & tablet for boat instrumentation

Nomad Portable Class B AIS Transponder

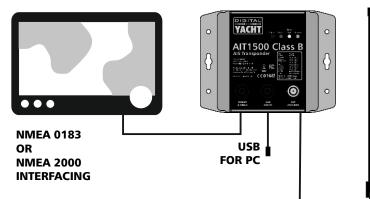


Nomad is a full function Class B AIS transceiver (transmit and receive) with built in wireless interface designed to allow iPads, tablets, smartphones and PCs to become a full function navigation device with a compatible app. It's self powered from any USB style connection so can be used with 3rd party USB battery packs, PCs or a simple USB 12V cord as a totally portable AIS transponder. With a built in GPS, it will provide the application with GPS and AIS data for real time navigation as well as transmitting AIS data to other nearby vessels.

CHOOSE ANY SOURCE OF USB POWER

System Components		Price
NOMAD PORTABLE CLASS B	£	475.00

AIT1500 Class B AIS Transponder



A simple, yet high performance Class B tranceiver with integrated GPS antenna. Ideal for use on board smaller vessels like RIBs, center consoles or even jetskis, tenders or kayaks. Choose from either a NMEA 0183 or NMEA 2000 interface.

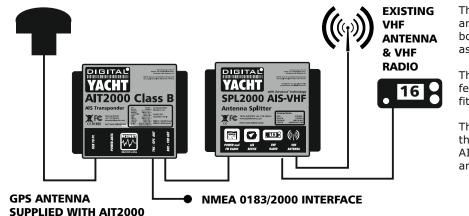
Both models also have a USB interface

Matching SPL1500 VHF-AIS antenna splitter also available or just connect to a dedicated VHF/AIS antenna like the KS30 1m GRP whip.

KS30 AIS ANTENNA **OPTION**

System Components		Price
AIT1500 NMEA 0183	£	420.00
AIT1500 NMEA 2000	£	450.00
SPL1500 OPTION	£	195.00
KS30 AIS ANTENNA OPTION	£	50.00

AIT2000 Class B AIS with ZeroLoss VHF-AIS Antenna Splitter



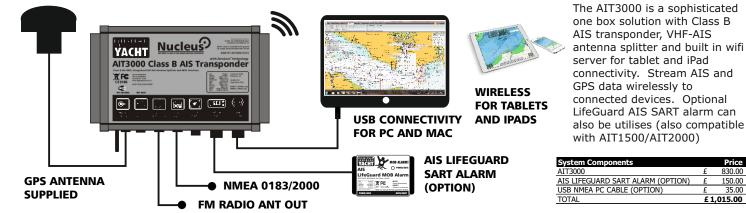
The AIT2000 comes complete with an external GPS antenna so is suitable for mounting on all types of boat. It has NMEA 0183 and NMEA 2000 interfaces as well as a USB PC/MAC connection.

There is also a 2nd NMEA output to provide a GPS feed for a DSC VHF radio. The AIT2000 can also be fitted with a silence switch to mute transmissions.

The matching, patented, ZeroLoss SPL2000 allows the main VHF antenna to be shared with VHF and AIS or alternatively, just connect to a spare VHF antenna.


System Components		Price
AIT2000 CLASS B AIS	£	475.00
SPL2000 AIS-VHF ANTENNA SPLITTER	£	215.00
TOTAL	£	690.00

AIT3000 With Integrated Antenna Splitter and WiFi






Easy PC Nav System with GPS



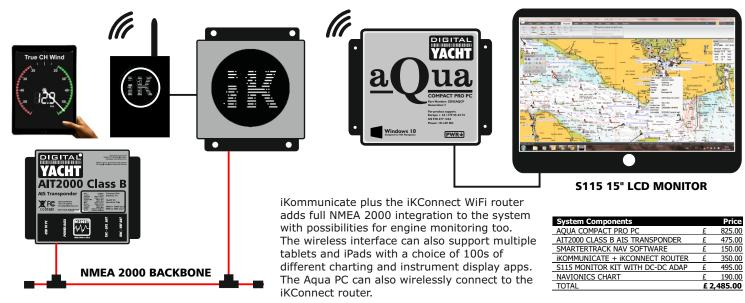
PC Nav System with GPS, Wind & AIS Class B Transponder



This system builds on the basic package and includes AIS (Class B transponder) plus a WND100 wind transducer integrated too for wind speed and angle information. SmarterTrack software offers an advanced AIS display with colour coded targets and alarms for CPA and TCPA. The AIT2000 allows interfacing to traditional chart plotters with a NMEA 0183 and NMEA 2000 interface. There is also a GPS NMEA output for DSC VHFs.

System Components		Price
AQUA COMPACT PRO PC	£	825.00
AIT2000 CLASS B AIS TRANSPONDER	£	475.00
SMARTERTRACK NAV SOFTWARE	£	150.00
USB-NMEA ADAPTOR	£	35.00
S115 MONITOR KIT WITH DC-DC ADAP	£	495.00
WND100 WIND TRANSDUCER (OPTION)	£	250.00
NAVIONICS CHART	£	190.00
TOTAL	£ 2	,420.00

PC Nav System with GPS, AIS & iKommunicate WiFi Interface



iSeaSense



Wind Pack

Ð digital YACHT **Wind** Sense Utilise your tablet or Ο NMEA OUT NMEA IN


A great starter pack for any sailor looking to add wind instrumentation. WindSense has a very high quality mast head unit which is wired to the below deck wifi box - providing a feed for up to 7 connected devices

smartphone as an instrument display with 100's compatible apps. NMEA output for traditional instrument displays and input for any compatible NMEA 0183 data



WINDSENSE WIRELESS WIND SYSTEM

Depth, Speed, Wind & Temp Pack



All the features of the Wind pack but with the addition of a smart depth/speed/temp transducer to provide a complete wind, speed, depth and temperature based solution.

With the addition of boat speed information, compatible apps can calculate true wind speed and angle as well as VMG

System Components	Price
WINDSENSE WIRELESS WIND SYSTEM	£375.00
DST800 SPEED/DEPTH/TEMP TRANSDUCER	£350.00
TOTAL	£725.00

Advanced integrated pack with AIS, GPS and Instrumentation

(For any 3rd party system 4800/38400 baud)

